# AMES POLICE DEPARTMENT MONTHLY ACTIVITY REPORT July 2021





SUMMARY July Calls for Service: 2357 July Arrests/Charges: 83 July Citations: 149 July Use of Force Incidents: 3

Year to date Calls for Service: 15373July Accidents: 92\$432,000 Total Estimated DamageJuly Written Warnings: 73

July Training: Diversity, Equity, and Inclusion Training all employees. (Supervisors 6 hrs./all other staff 2 hours)

July Outreach and Engagement: Officers handed out stickers at the 4<sup>th</sup> of July Parade. Chief Huff participated in the Summer Reading program by reading a children's' book at the pool. Chief Huff and Detective Koepping assisted with the Community ID program at St. Thomas Aquinas on July 17 from 9am to 3pm.

### USE OF FORCE DETAIL

#### Incident 1:

Use of Force: Taser Deployment Date: July 3, 2021 at 11:41 Details: Officers called to a suicidal subject. Upon their arrival, the subject was attempting to cut their own throat with a knife. Officer deployed a Taser to stop the subject from further self-harm. Subject was taken to Mary Greeley Medical Center for evaluation. Charges: None

Demographics: 59-year-old white female.

## Incident 2:

Use of Force: Pointing duty handgun at suspect Date: July 5, 2021 at 16:26 Details: Officers were called to investigate a burglary. The suspect fled in a vehicle. After a short pursuit, officers were able to stop the vehicle. The suspect was ordered to exit the vehicle while at gunpoint. The suspect was taken into custody without any further use of force.

Charges: Eluding, Driving While Revoked, and open container

Demographics: 36-year-old black male

## Incident 3:

Use of Force: Grabbed arms and held for handcuffing Date: July 20, 2021 at 17:46

Details: Officers were called to a private residence where a guardian reported a juvenile having a mental health issue and out of control. The juvenile attempted to start a fire to burn the house down. When officers arrived, the parent was physically restraining the juvenile from assaulting family members. Officers grabbed the juvenile and held them down until they could be secured with handcuffs and transferred to MGMC for evaluation.

Charges: None

Demographics: 11-year-old white male.

		ving are both physical arrests and release	on citation)
ChargeAgeRaceGen136WMDRIVING UNDER SUSPENSIOFAILURE TO APPEAR - WARRFAILURE TO APPEAR - WARR	07/01/21 0244 N ANT	Location of Arrest 201 WELLONS DR	<u>Hometown</u> AMES, IA
2 20 W M DRIVING WHILE REVOKED DRIVING UNDER SUSPENSIO FAILURE TO PROVE SECURIT FAILURE TO WEAR OR MAIN	N Y AGAINST LIABILITY	539 12TH ST/WILSON AVE	OGDEN, IA
3 24 W M URINATION IN PUBLIC	07/01/21 1527	111 DUFF AVE	AMES, IA
4 49 W M CRIMINAL MISCHIEF 5TH	07/01/21 1030	700 TOP O HOLLOW RD	AMES, IA
5 31 W M CRIMINAL MISCHIEF 4TH DE POSSESSION OF DRUG PARA		111 DUFF AVE	AMES, IA
6 60 W M WARRANT/OUT OF COUNTY	07/02/21 2012	100 MAIN ST	AMES, IA
7 40 W F DRIVING UNDER SUSPENSIO		221 S OAK AVE	NEVADA, IA
8 34 W M SIMPLE/SERIOUS DOMESTIC		2514 MELROSE AVE SE	AMES, IA
<b>9                                    </b>		819 BEACH AVE/FRILEY RD	AMES, IA
<b>10       20    B     M</b> FAILURE TO APPEAR - FELON	07/03/21 1942 IY OR AWAITING SENT		AMES, IA
<b>11         45    W    M</b> WARRANT/OUT OF COUNTY		515 CLARK AVE	LATIMER, IA
<b>12 36 B M</b> ELUDING DRIVING WHILE REVOKED OPEN CONTAINER IN VEHICI		US HIGHWAY 30/INTERSTATE 35	AMES, IA
13 22 W M CONTEMPT-VIOLATION OF N		515 CLARK AVE ECTIVE ORDER	BOONE, IA
14 51 W M CONTEMPT-VIOLATION OF N		404 GARDEN RD ECTIVE ORDER	AMES, IA
<b>15 19 W M</b> CONCEALED WEAPON GUN POSSESSION OF A CONTROL FAILURE TO APPEAR - WARR FAILURE TO APPEAR - WARR	/ DANGEROUS WEAPO LED SUBSTANCE - MAF ANT		AMES, IA

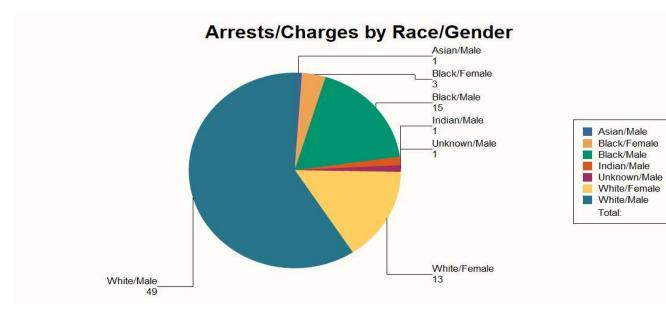
CRIMINAL TRESPAS	SS		1404 CRESCENT ST	NEVADA, IA
<b>17 20 B</b> WARRANT/OUT OF	COUNTY	07/08/21 2043	129 HAYWARD AVE	SAINT PAUL, MN
<b>18 28 V</b> OWI 1ST OFFENSE	VF	07/08/21 0014	640 S 4TH ST	AMES, IA
FELON IN POSSESS	ION OF FIREA		<b>129 HAYWARD AVE</b> ES	MESA, AZ
THEFT 5TH DEGREE FAILURE TO APPEA ESCAPE FROM CUS	R - WARRAN TODY CONVI TH OFFICIAL A JSPENSION R - WARRAN E - ALL OTHEF	T CTED OF FELONY ACTS - SIM/SER ASS. T		NEVADA, IA
21 19 B THEFT 5TH DEGREE			534 S DUFF AVE	DES MOINES, IA
22 21 V OWI 1ST OFFENSE FAILURE TO PROVE		<b>07/09/21 0222</b> GAINST LIABILITY	515 CLARK AVE	IOWA CITY, IA
23 23 B THEFT 5TH DEGREE			534 S DUFF AVE	DES MOINES, IA
THEFT 5TH DEGREE	e - Shopliftii <b>V M</b>	NG 07/10/21 2057		DES MOINES, IA LIDDERDALE, IA
THEFT 5TH DEGREE 24 39 V FAILURE TO APPEA	e - Shopliftii <b>V M</b>	NG 07/10/21 2057	HAMILTON COUNTY JAIL	
THEFT 5TH DEGREE 24 39 V FAILURE TO APPEA 25 51 V TRESPASS	E - SHOPLIFTII V M R - WARRAN <sup>-</sup> V M V F	NG 07/10/21 2057 07/11/21 1302 07/12/21 2239	HAMILTON COUNTY JAIL	LIDDERDALE, IA AMES, IA
THEFT 5TH DEGREE2439VFAILURE TO APPEA2551V2551VTRESPASS2624V	E - SHOPLIFTI V M R - WARRAN <sup>T</sup> V <b>F</b> R - WARRAN <sup>T</sup> V M R - WARRAN	NG 07/10/21 2057 07/11/21 1302 07/12/21 2239 07/12/21 1425	HAMILTON COUNTY JAIL 4014 BAUGHMAN RD 100 FRANKLIN AVE/LINCOLN WAY	LIDDERDALE, IA AMES, IA
THEFT 5TH DEGREE 24 39 V FAILURE TO APPEA 25 51 V TRESPASS 26 24 V FAILURE TO APPEA 27 44 V FAILURE TO APPEA	E - SHOPLIFTI V M R - WARRAN <sup>T</sup> V <b>F</b> R - WARRAN <sup>T</sup> R - WARRAN <sup>T</sup> R - WARRAN <sup>T</sup> R - WARRAN <sup>T</sup>	NG 07/10/21 2057 07/11/21 1302 07/12/21 2239 07/12/21 1425	HAMILTON COUNTY JAIL 4014 BAUGHMAN RD 100 FRANKLIN AVE/LINCOLN WAY 515 CLARK AVE	LIDDERDALE, IA AMES, IA AMES, IA
THEFT 5TH DEGREF2439VFAILURE TO APPEA2551V2551VVTRESPASS2624V2624VVFAILURE TO APPEA2744VFAILURE TO APPEAFAILURE TO APPEA2822VFAILURE TO APPEAFAILURE TO APPEA2822VFAILURE TO APPEAFAILURE TO APPEA2822VFAILURE TO APPEAFAILURE TO APPEA	E - SHOPLIFTI V M R - WARRAN <sup>®</sup> V F R - WARRAN <sup>®</sup> R - WARRAN <sup>®</sup> R - WARRAN <sup>®</sup> R - WARRAN <sup>®</sup> N M R - WARRAN <sup>®</sup> V M CONTROLLED SS	NG 07/10/21 2057 07/11/21 1302 07/12/21 2239 07/12/21 1425 07/12/21 0845 07/12/21 0845 07/12/21 1756 SUBSTANCE - 2ND	HAMILTON COUNTY JAIL 4014 BAUGHMAN RD 100 FRANKLIN AVE/LINCOLN WAY 515 CLARK AVE 1315 S B AVE	LIDDERDALE, IA AMES, IA AMES, IA DES MOINES, IA

<b>31</b> CRIMINAL	<b>40</b> TRESI	<b>W</b> PASS	F	07/12/21	1727	534 S DUFF AVE	NEVADA, IA
32	18	W	F	07/13/21	0242	1001 E LINCOLN WAY/SONDROL AVE	AMES, IA
POSSESSI POSSESSI					E - MAR	IJUANA 2ND OFF	
<b>33</b> OWI 2ND	<b>21</b> OFFEN	<b>W</b> NSE	F	07/13/21	1141	1315 S B AVE	COUNCIL BLUFFS, IA
<b>34</b> OWI 1ST (	52 OFFEN	<b>W</b> SE	F	07/14/21	1347	512 E LINCOLN WAY	AMES, IA
<b>35</b> DRIVING I	23 UNDEF	<b>B</b> R SUSPE	F INSION	07/14/21	0234		CLIVE, IA
<b>36</b> Contemp	<b>22</b> PT OF (		М	07/14/21	2220	2101 OAKWOOD RD	AMES, IA
<b>37</b> CHILD ENI	<b>30</b> DANGI	<b>W</b> ERMEN	<b>M</b> T (OTHER	<b>07/14/21</b> ) AGGRAVA		227 S 5TH ST	NEVADA, IA
<b>38</b> DRIVING I FAILURE T	-			<b>07/14/21</b> GAINST LIAB		LINCOLN WAY/BEACH AVE	NEVADA, IA
<b>39</b> DRIVING I	20 UNDEF	<b>B</b> R SUSPE	<b>M</b> Insion	07/15/21	0236	111 DUFF AVE	AMES, IA
				07/15/21 LED SUBST LED SUBST	ANCE	108 S 5TH ST	AMES, IA
<b>41</b> CONTEMF	<b>29</b> PT-VIO	<b>W</b> LATION	<b>M</b> I OF NO-C			<b>1315 S B AVE</b> ECTIVE ORDER	ROLAND, IA
<b>42</b> PUBLIC IN	<b>57</b> ITOXIC	<b>W</b> ATION	М	07/16/21	1817	2099 SE 16TH ST/S DAYTON AVE	AMES, IA
<b>43</b> THEFT 5TI TRESPASS THEFT 4TI	5				1943	203 S 5TH ST	NEVADA, IA
<b>44</b> DRIVING V WARRAN WARRAN	T/OUT	OF CO	UNTY	07/17/21	0207	1599 S DAYTON AVE/SE 16TH ST	AMES, IA
<b>45</b> WARRAN <sup>-</sup>	<b>37</b> T/OUT		<b>M</b> UNTY	07/17/21	1620	515 CLARK AVE	AMES, IA
<b>46</b> PUBLIC IN	<b>57</b> ITOXIC	<b>B</b> ATION	М	07/17/21	2238	1111 DUFF AVE	DES MOINES, IA
<b>47</b> CHILD ENI	<b>49</b> DANGI	<b>W</b> ERMEN	<b>F</b> T (OTHER	<b>07/17/21</b> ) AGGRAVA		515 CLARK AVE	AMES, IA
<b>48</b> FAILURE T	<b>21</b> TO APP		<b>F</b> VARRANT		1358	515 CLARK AVE	MARSHALLTOWN, IA
							4   Page

<b>49 2</b> FAILURE TO FAILURE TO		VARRANT		2143	1315 S B AVE	MADRID, IA
50 20 FAILURE TO	2 <b>0 W</b> APPEAR - V		• •	1736	1221 MAYFIELD DR	CORNING, IA
51 43	3 B	М	07/19/21	2152	1221 MAYFIELD DR	AMES, IA
CONTEMPT-	-VIOLATION	I OF NO-C	ONTACT OF	R PROTE	ECTIVE ORDER	
<b>52                                    </b>		UNTY	07/19/21	1259	3323 TRIPP ST	DAYTON, IA
	<b>4 W</b> -VIOLATION				1315 S B AVE ECTIVE ORDER	AMES, IA
54 2 DRIVING UN	B B NDER SUSPE		07/19/21	0126	3117 LINCOLN WAY	DES MOINES, IA
55 2 PROBATION	<b>5 B</b> I VIOLATION	M	07/20/21	0700	900 BLOCK S DUFF	AMES, IA
56 7 Harboring	7 <b>7 W</b> G A RUNAW	<b>M</b> AY CHILD	07/21/21	0634	1007 JARRETT CIR	AMES, IA
					2907 NORTHWOOD DR ID ENTERING	CEDAR RAPIDS, IA
58 3 ALL OTHER A CRIMINAL M				0353	200 S 5TH ST	AMES, IA
<b>59 3</b> WARRANT/C	6 U OUT OF CO	<b>M</b> UNTY	07/21/21	1746	207 S DUFF AVE	MECHANICSBURG,
60 3 FAILURE TO	<b>7 W</b> APPEAR - V	<b>M</b> VARRANT	07/22/21	2327	1315 S B AVE	AMES, IA
61 43 FAILURE TO WARRANT/C	APPEAR-NO OUT OF CO	<b>M</b> ON FELON UNTY			<b>1239 NORTHWESTERN AVE/13TH ST</b> S)	AMES, IA
<b>62 2</b> WARRANT/C	OUT OF CO	<b>M</b> UNTY	07/24/21	2100	125 E 5TH ST	AMES, IA
63 63 DRIVING UN	5 W NDER SUSPE	<b>M</b> INSION	07/25/21	1704	139 S 2ND ST/S SHERMAN AVE	AMES, IA
BURGLARY 3 BURGLARY 3	3RD DEGRE	E - BURGL	ARY/BREAK ARY/BREAK	(ING AN (ING AN	<b>515 CLARK AVE</b> ID ENTERING ID ENTERING ID ENTERING	STORY CITY, IA
65 20 ROBBERY 1S ATTEMPT TO INTIMIDATIO	O COMMIT	MURDER			428 STONEHAVEN DR	AMES, IA

	50 W -VIOLATION		<b>07/27/21 0001</b> DNTACT OR PROTE	<b>3420 AURORA AVE</b> CTIVE ORDER	AMES, IA
	<b>35 W</b> N OF THEFT ECTION SHIE	DETECTIO	<b>07/27/21 1747</b> N REMOVAL DEVIC TION		AMES, IA
FAILURE TO FAILURE TO FAILURE TO	<b>32 W</b> ) APPEAR - W ) APPEAR - W ) PROVE SEC NDER SUSPE	VARRANT VARRANT URITY AGA	<b>07/27/21 2220</b> AINST LIABILITY	2617 KINGSTON DR	AMES, IA
CRIMINAL N	<b>42 W</b> MISCHIEF 2N JSE OF FIRE (	ID DEGREE		112 STATE AVE/WOOD ST	AMES, IA
	<b>34 W</b> INT 3RD DEG		07/27/21 2151	1510 DELAWARE AVE	AMES, IA
FAILURE TO DRIVING UN FAILURE TO	<b>24 W</b> ) APPEAR - W NDER SUSPE ) APPEAR - W ) APPEAR - W	VARRANT NSION VARRANT	07/28/21 2017	439 S 3RD ST/S WALNUT AVE	AMES, IA
<b>72 1</b> FAILURE TO			<b>07/28/21 0704</b> FFENDER REGISTR		PETERSON, IA
	<b>22 B</b> NDER SUSPE		07/28/21 0111	120 S KELLOGG AVE	DES MOINES, IA
INTERFEREM	NCE WITH O	FFICIAL AC	<b>07/29/21 1625</b> CTS - ALL OTHER OF RSON TO DRIVE		AMES, IA

<b>76</b> DRIVING FAILURE				07/29/21 1905	2701 KNAPP ST/S SHELDON AVE	AMES, IA
<b>77</b> CRIMINA	<b>53</b> L MISC		<b>M</b> TH DEGRE	<b>07/29/21 0114</b> E	0000 HOMELESS	FAYETTE, IA
<b>78</b> UNAUTH	<b>40</b> ORIZED			<b>07/29/21 0736</b> CARD < 1000	115 FRANKLIN AVE	AMES, IA
<b>79</b> CONTROI	<b>24</b> LED SU		<b>M</b> NCE VIOLA	07/30/21 1524 Ation	1315 S B AVE	AMES, IA
		JBSTA	<b>M</b> NCE VIOLA AL PENALI		515 CLARK AVE	AMES, IA
<b>81</b> FAILURE <sup>-</sup> WARRAN			<b>M</b> WARRANT UNTY	• •	1315 S DAYTON AVE	DES MOINES, IA
<b>82</b> OWI 1ST DRUG PC				07/31/21 0759	515 CLARK AVE	GILBERT, IA
83	65	w	F	07/31/21 0001	310 KELLOGG AVE	PARKERSBURG, IA
ANIMALS	IN MC	TOR V	EHICLES;	RESCUE		



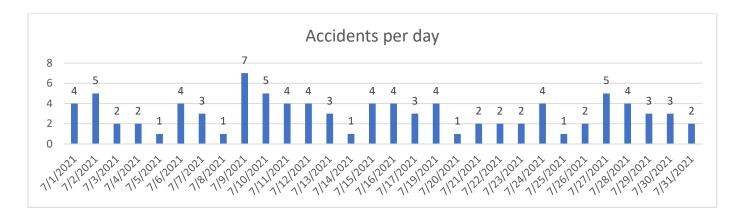
Black/Female Black/Male

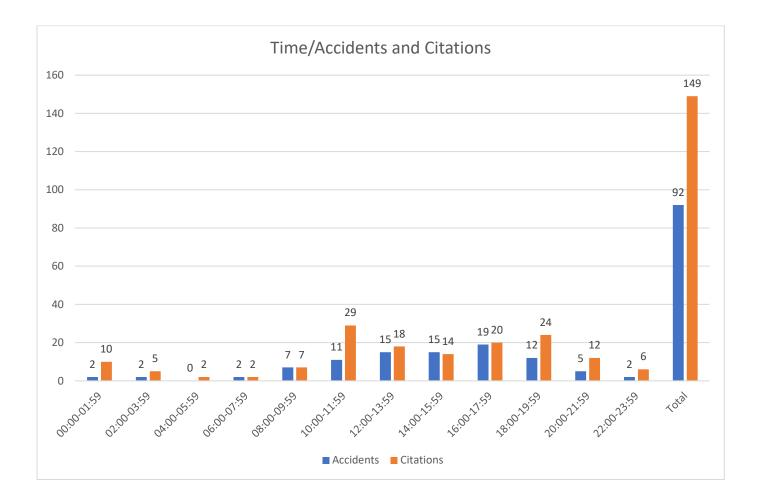
Unknown/Male

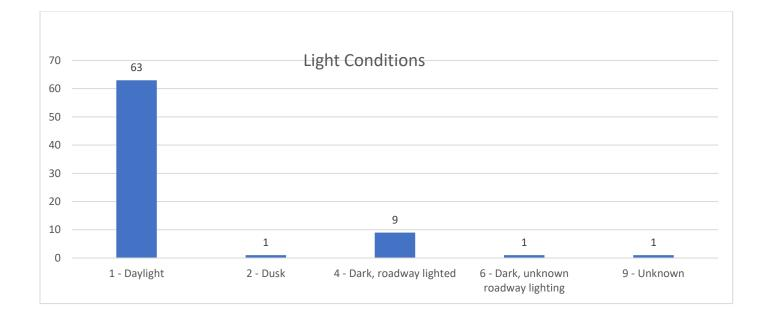
Indian/Male

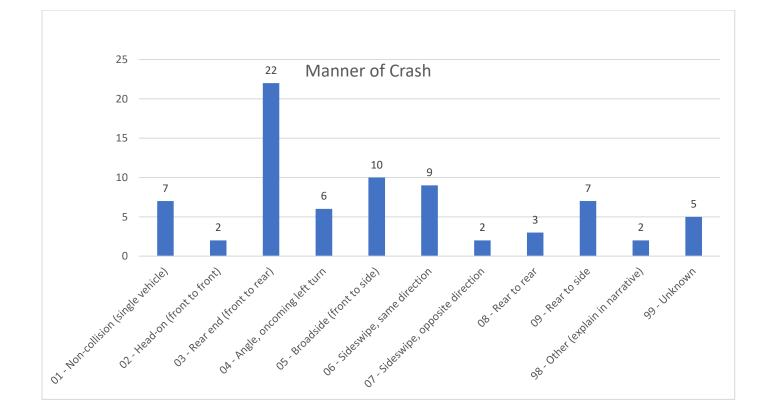
Total:

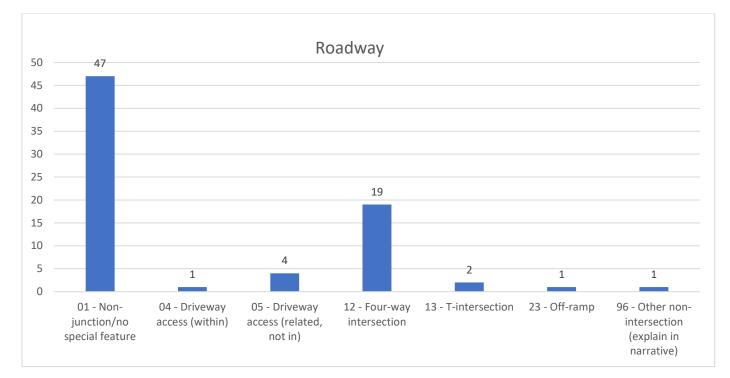
#### **TRAFFIC ANALYSIS**

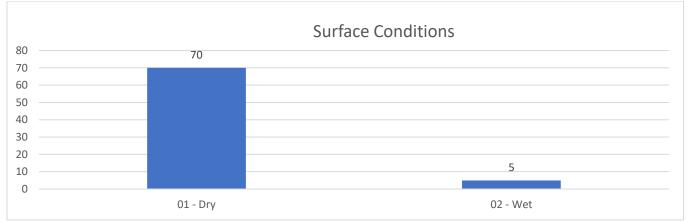


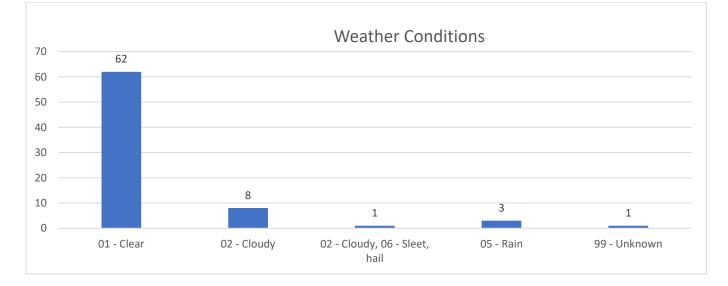


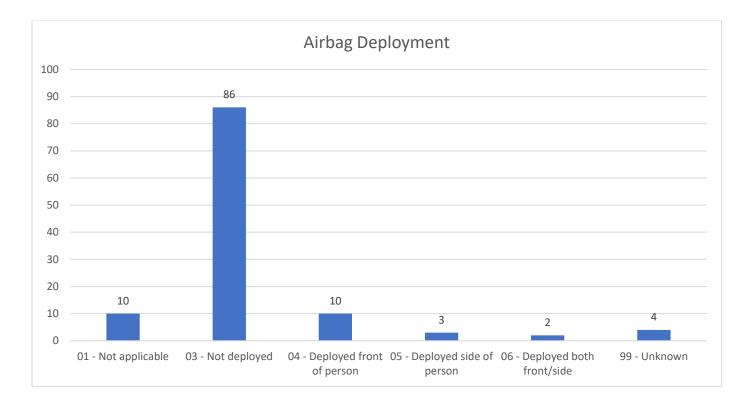


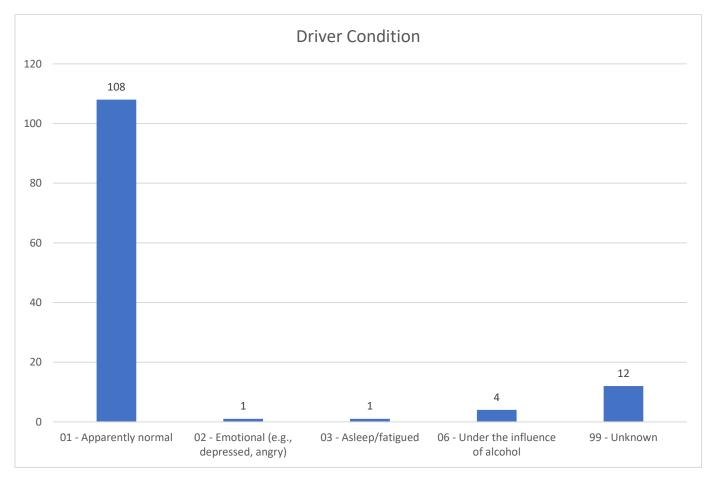


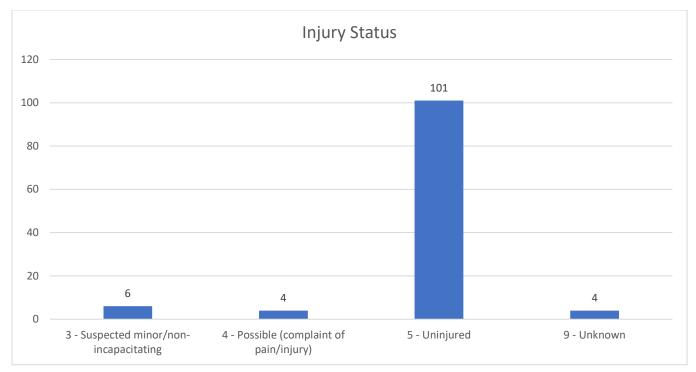


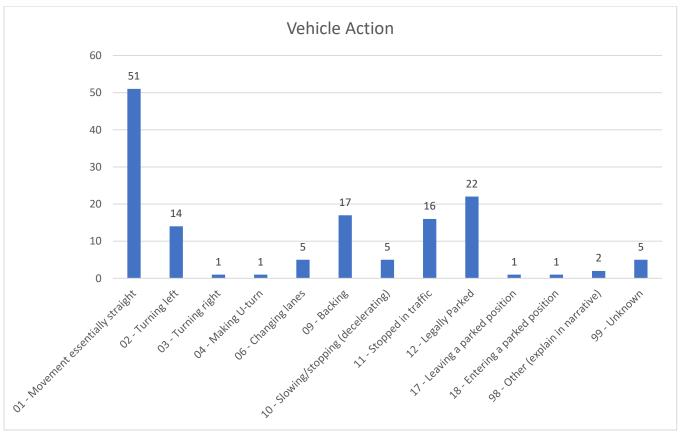


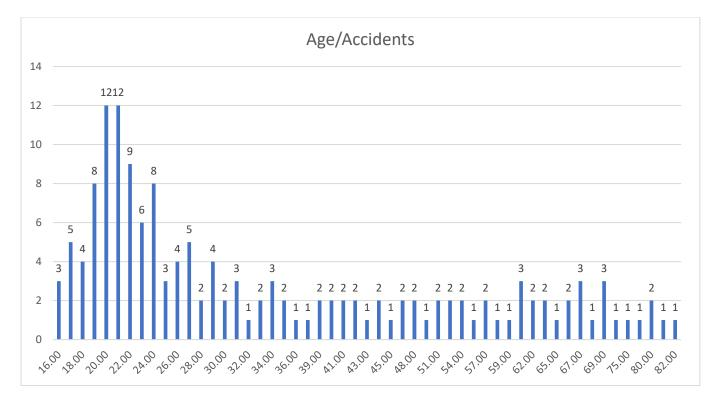




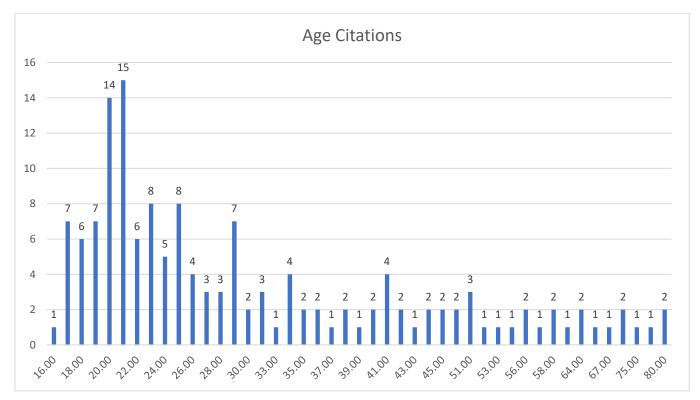


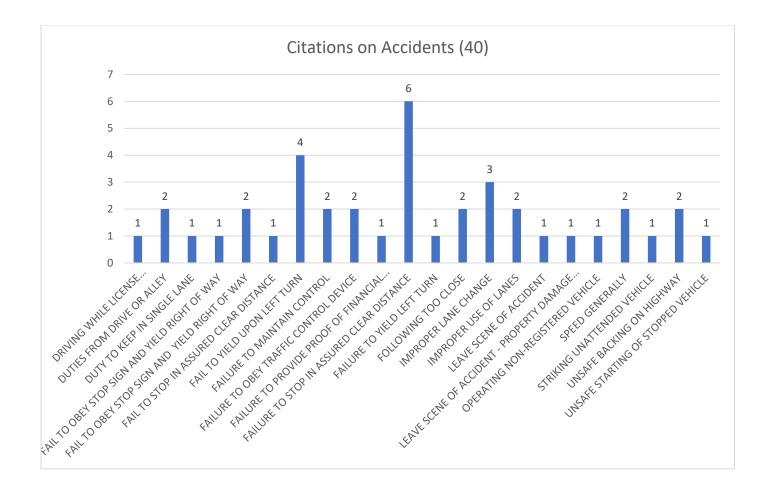












#### **CITATION DETAILS**

#### TIME DATE AGE SEX RACE VIOLATION 7/1/2021 12:54 31 SPEED (1-5 OVER POSTED SPEED) actual speed 41mph radar F A 7/1/2021 10:28 23 **USE ELECTRONIC COMMUNICATION DEVICE - AGE 18 OR ABOVE** F W F 17:18 7/1/2021 21 FAILURE TO STOP IN ASSURED CLEAR DISTANCE W 10:50 7/1/2021 21 SPEEDING 55 OR UND ZONE (1 THRU 5 OVER) ACTUAL SPEED 47 MPH F W F 10:26 7/1/2021 35 **USE ELECTRONIC COMMUNICATION DEVICE - AGE 18 OR ABOVE** W 7/1/2021 W 11:14 20 FAILURE TO PROVIDE PROOF OF FINANCIAL LIABILITY М 11:14 7/1/2021 20 FAILURE TO MAINTAIN OR USE SAFETY BELTS - ADULT Μ W 12:20 7/1/2021 20 FAIL TO YIELD UPON LEFT TURN F W 11:16 7/1/2021 24 SPEED (1-5 OVER POSTED SPEED) actual speed 41mph radar Μ W 17:24 7/2/2021 25 FAILURE TO STOP IN ASSURED CLEAR DISTANCE Μ А 03:47 7/2/2021 19 FAILURE TO MAINTAIN CONTROL Μ А 22:46 7/2/2021 27 NO VALID DRIVERS LICENSE Μ В 22:46 7/2/2021 27 **OPERATION WITHOUT REGISTRATION CARD OR PLATE** Μ В 08:39 7/2/2021 26 FAILURE TO OBEY TRAFFIC CONTROL DEVICE F W 14:14 7/2/2021 40 FAILURE TO STOP IN ASSURED CLEAR DISTANCE F W 18:22 7/3/2021 29 FRAUDULENT USE OF REGISTRATION М W 7/3/2021 29 18:22 **OPERATING NON-REGISTERED VEHICLE** Μ W 18:22 7/3/2021 29 FAILURE TO PROVIDE PROOF OF FINANCIAL LIABILITY Μ W

18:22	7/3/2021	29	FRAUDULENT USE OF REGISTRATION	М	W
10:28	7/4/2021	19	FAIL TO YIELD UPON LEFT TURN	F	W
17:47	7/4/2021	22	IMPROPER USE OF LANES	Μ	W
12:54	7/5/2021	30	FAILURE TO OBEY TRAFFIC CONTROL DEVICE	F	W
01:02	7/5/2021	17	FAILURE TO OBEY TRAFFIC CONTROL DEVICE	М	W
00:10	7/6/2021	26	PASSING CONTRARY TO HIGHWAY SIGN OR MARKING	М	А
21:02	7/6/2021	25	SPEEDING 55 OR UND ZONE (11 THRU 15 OVER)	М	В
22:30	7/6/2021	18	VEHICLES FAIL TO RESPOND TO STEADY RED LIGHT	F	W
22:30	7/6/2021	18	FAILURE TO OBEY TRAFFIC CONTROL DEVICE	F	W
09:30	7/6/2021	19	FOLLOWING TOO CLOSE	F	W
01:08	7/6/2021	19	SPEEDING OVER 55 ZONE (6THRU 10 OVER)	М	W
08:31	7/6/2021	67	FAIL TO YIELD UPON LEFT TURN	F	W
19:17	7/6/2021	20	SPEEDING 55 OR UND ZONE (6 THRU 10 OVER)	F	W
14:20	7/7/2021	80	FAILURE TO STOP IN ASSURED CLEAR DISTANCE	F	U
14:50	7/7/2021	20	SPEED GENERALLY	F	W
09:22	7/8/2021	25	SPEED (1-5 OVER POSTED SPEED) actual speed 42mph radar	М	W
18:51	7/9/2021	60	UNSAFE STARTING OF STOPPED VEHICLE	F	W
11:05	7/9/2021	20	FAIL TO YIELD UPON LEFT TURN	F	W
21:46	7/9/2021	31	FAILURE TO PROVIDE PROOF OF FINANCIAL LIABILITY	M	W
09:56	7/10/2021	17	FAILURE TO STOP IN ASSURED CLEAR DISTANCE	M	W
15:52	7/10/2021	34	FAIL TO OBEY STOP SIGN AND YIELD RIGHT OF WAY	F	W
18:23	7/10/2021	80	UNSAFE BACKING ON HIGHWAY	F	W
14:26	7/11/2021	28	OPERATION WITHOUT REGISTRATION CARD OR PLATE	M	B
13:37	7/11/2021	24	FAILURE TO PROVIDE PROOF OF FINANCIAL LIABILITY	M	W
13:37	7/11/2021	24	OPERATING NON-REGISTERED VEHICLE	M	W
18:01	7/11/2021	17	IMPROPER USE OF LANES	M	W
07:33	7/12/2021	58	DUTIES FROM DRIVE OR ALLEY	F	W
12:32	7/12/2021	21	DUTIES FROM DRIVE OR ALLEY	F	W
15:34	7/12/2021	42	NO VALID DRIVERS LICENSE	M	W
15:34	7/12/2021	42	FAIL TO YIELD UPON ENTERING THROUGH HIGHWAY	M	W
09:25	7/12/2021	25	OPERATING NON-REGISTERED VEHICLE	M	B
		77	FAIL TO OBEY STOP SIGN AND YIELD RIGHT OF WAY		ь W
18:55	7/13/2021 7/13/2021	25		M	W
19:15			OPERATION WITHOUT REGISTRATION CARD OR PLATE NO VALID DRIVERS LICENSE	M	
22:37	7/13/2021	41		M F	W
09:06	7/13/2021	55	SPEED (1-5 OVER POSTED SPEED) actual speed 40mph radar	-	W
10:18	7/13/2021	19	SPEED (1-5 OVER POSTED SPEED) actual speed 40mph radar	F	W
15:57	7/14/2021	27	OPERATING NON-REGISTERED VEHICLE	M	W
12:34	7/14/2021	21	LEAVE SCENE OF ACCIDENT - FAIL TO PROVIDE AID OR INFORMATION	F	W
12:34	7/14/2021	21		F	W
12:34	7/14/2021	21	USE ELECTRONIC COMMUNICATION DEVICE - AGE 18 OR ABOVE	F	W
03:44	7/14/2021	29	FAILURE TO PROVIDE PROOF OF FINANCIAL LIABILITY	M	W
02:20	7/15/2021	20	FAILURE TO PROVIDE PROOF OF FINANCIAL LIABILITY	M	В
11:54	7/15/2021	41	NO VALID DRIVERS LICENSE	F	W
11:54	7/15/2021	41	FAILURE TO PROVIDE PROOF OF FINANCIAL LIABILITY	F	W
11:54	7/15/2021	41	OPERATION WITHOUT REGISTRATION CARD OR PLATE	F	W
17:24	7/15/2021	35	IMPROPER LANE CHANGE	F	W

14:16	7/15/2021	24	FAILURE TO STOP IN ASSURED CLEAR DISTANCE	F	W
16:34	7/16/2021	34	NO VALID DRIVERS LICENSE	М	В
16:34	7/16/2021	34	FAIL TO OBEY STOP SIGN AND YIELD RIGHT OF WAY	М	В
16:34	7/16/2021	34	FAILURE TO PROVIDE PROOF OF FINANCIAL LIABILITY	М	В
10:15	7/16/2021	22	SPEED (1-5 OVER POSTED SPEED) actual speed 43mph radar	М	В
14:24	7/16/2021	16	FAILURE TO STOP IN ASSURED CLEAR DISTANCE	F	U
00:48	7/16/2021	20	FAILURE TO PROVIDE PROOF OF FINANCIAL LIABILITY	М	U
14:23	7/16/2021	46	IMPROPER LANE CHANGE	F	W
07:27	7/16/2021	39	FAILURE TO OBEY TRAFFIC CONTROL DEVICE	М	W
20:06	7/16/2021	51	OPERATION WITHOUT REGISTRATION CARD OR PLATE	М	W
11:12	7/16/2021	53	SPEEDING OVER 55 ZONE (1THRU 5 OVER)	F	W
10:56	7/16/2021	23	SPEEDING OVER 55 ZONE (11THRU 15 OVER)	F	W
21:25	7/16/2021	22	SPEEDING 55 OR UND ZONE (1 THRU 5 OVER)	F	W
01:26	7/16/2021	18	NO VALID DRIVERS LICENSE	М	W
01:26	7/16/2021	18	SPEEDING 55 OR UND ZONE (21 OR OVER)	М	W
22:31	7/17/2021	51	NO VALID DRIVERS LICENSE	М	W
17:18	7/17/2021	56	STRIKING UNATTENDED VEHICLE	М	W
02:33	7/17/2021	17	VIOLATION OF GRADUATED LICENSE CONDITION	F	W
02:33	7/17/2021	17	FAILURE TO MAINTAIN CONTROL	F	W
02:33	7/17/2021	17	OPERATING NON-REGISTERED VEHICLE	F	W
13:00	7/18/2021	73	FAILURE TO PROVIDE PROOF OF FINANCIAL LIABILITY	F	W
13:00	7/18/2021	73	OPERATION WITHOUT REGISTRATION CARD OR PLATE	F	W
10:54	7/18/2021	20	FAILURE TO USE SEAT BELT	М	W
16:06	7/19/2021	17	UNSAFE BACKING ON HIGHWAY	М	Α
11:29	7/19/2021	23	FAIL TO YIELD UPON LEFT TURN	F	W
20:43	7/19/2021	20	IMPROPER LANE CHANGE	F	W
00:44	7/19/2021	37	FAILURE TO PROVIDE PROOF OF FINANCIAL LIABILITY	М	W
19:02	7/19/2021	64	DEPOSITING OR THROWING LITTER ON HIGHWAY	М	W
18:32	7/19/2021	21	SPEEDING 55 OR UND ZONE (1 THRU 5 OVER)	М	W
00:05	7/19/2021	36	NO VALID DRIVERS LICENSE	М	W
19:02	7/19/2021	64	OPEN CONTAINER - DRIVER 21 YRS OLD AND OLDER	М	W
19:26	7/19/2021	20	OPERATING NON-REGISTERED VEHICLE	F	W
19:46	7/19/2021	22	FAIL TO OBEY STOP SIGN AND YIELD RIGHT OF WAY	F	W
00:05	7/19/2021	36	FAILURE TO PROVIDE PROOF OF FINANCIAL LIABILITY	М	W
19:59	7/20/2021	22	SPEEDING 55 OR UND ZONE (11 THRU 15 OVER)	F	W
17:21	7/20/2021	21	FAIL TO OBEY STOP SIGN AND YIELD RIGHT OF WAY	М	W
19:42	7/20/2021	20	SPEEDING 55 OR UND ZONE (11 THRU 15 OVER)	М	W
20:52	7/20/2021	21	FAIL TO OBEY STOP SIGN AND YIELD RIGHT OF WAY	F	W
13:48	7/20/2021	21	LEAVE SCENE OF ACCIDENT - PROPERTY DAMAGE ONLY	F	W
16:40	7/20/2021	21	FAIL TO OBEY STOP SIGN AND YIELD RIGHT OF WAY	F	W
16:19	7/20/2021	29	FAIL TO OBEY STOP SIGN AND YIELD RIGHT OF WAY	F	W
17:41	7/21/2021	51	OPERATION WITHOUT REGISTRATION CARD OR PLATE	М	W
21:23	7/21/2021	40	FAILURE TO PROVIDE PROOF OF FINANCIAL LIABILITY	М	W
13:09	7/22/2021	46	FAIL TO OBEY STOP SIGN AND YIELD RIGHT OF WAY	F	W
16:52	7/22/2021	18	FOLLOWING TOO CLOSE	Μ	W
17:32	7/23/2021	75	FAIL TO YIELD UPON LEFT TURN	М	W

19:25	7/23/2021	38	FAILURE TO PROVIDE PROOF OF FINANCIAL LIABILITY	М	w
19:25	7/23/2021	38	CARELESS DRIVING	М	W
19:05	7/24/2021	21	SPEEDING OVER 55 ZONE (1THRU 5 OVER)	F	В
19:49	7/24/2021	23	FAILURE TO STOP IN ASSURED CLEAR DISTANCE	F	W
19:47	7/24/2021	43	SPEED (1-5 OVER POSTED SPEED)	М	W
21:10	7/24/2021	19	SPEEDING 55 OR UND ZONE (1 THRU 5 OVER)	F	W
21:10	7/24/2021	19	OPERATION WITHOUT REGISTRATION CARD OR PLATE	F	W
20:05	7/24/2021	52	SPEED (1-5 OVER POSTED SPEED)	F	W
02:16	7/25/2021	58	NO VALID DRIVERS LICENSE	М	В
21:29	7/25/2021	28	STRIKING UNATTENDED VEHICLE	F	W
21:29	7/25/2021	28	FAILURE TO MAINTAIN CONTROL	F	W
16:38	7/25/2021	57	NO VALID DRIVERS LICENSE	М	W
19:52	7/25/2021	18	VEHICLES FAIL TO RESPOND TO STEADY RED LIGHT	М	W
16:38	7/25/2021	65	FAILURE TO PROVIDE PROOF OF FINANCIAL LIABILITY	М	W
16:04	7/26/2021	25	FAILURE TO PROVIDE PROOF OF FINANCIAL LIABILITY - ACCIDENT	F	W
16:04	7/26/2021	25	FAILURE TO STOP IN ASSURED CLEAR DISTANCE	F	W
15:55	7/28/2021	25	OPERATION WITHOUT REGISTRATION CARD OR PLATE	М	I
13:27	7/28/2021	21	SPEED (11-15 OVER POSTED SPEED) 60 in 35 zone	F	W
11:35	7/28/2021	45	DUTY TO STOP, GIVE INFORMATION AND AID	F	W
11:35	7/28/2021	45	SPEED GENERALLY	F	W
13:37	7/29/2021	21	SPEED (1-5 OVER POSTED SPEED) 50 in 35 zone	М	В
11:24	7/29/2021	23	DARK WINDOW OR WINDSHIELD	М	U
12:04	7/29/2021	21	USE ELECTRONIC COMMUNICATION DEVICE - AGE 18 OR ABOVE	F	W
12:27	7/29/2021	31	FAILURE TO USE SEAT BELT	М	W
12:15	7/29/2021	29	USE ELECTRONIC COMMUNICATION DEVICE - AGE 18 OR ABOVE	F	W
11:48	7/29/2021	20	SPEED (1-5 OVER POSTED SPEED)	F	W
12:04	7/29/2021	30	SPEED (1-5 OVER POSTED SPEED) 48 in 30 zone	М	W
13:20	7/29/2021	26	SPEED (1-5 OVER POSTED SPEED) 48 in 35 zone	М	W
12:59	7/29/2021	23	SPEEDING 55 OR UND ZONE (11 THRU 15 OVER)	М	W
17:00	7/29/2021	23	FAILURE TO USE SEAT BELT	М	W
18:52	7/29/2021	56	FAILURE TO USE SEAT BELT	М	W
16:37	7/29/2021	26	FAILURE TO USE SEAT BELT	М	W
01:55	7/30/2021	20	FAILURE TO PROVIDE PROOF OF FINANCIAL LIABILITY	F	В
11:11	7/30/2021	23	FAILURE TO OBEY TRAFFIC CONTROL DEVICE	F	W
13:05	7/31/2021	33	DUTY TO KEEP IN SINGLE LANE	М	А
11:56	7/31/2021	44	FAILURE TO PROVIDE PROOF OF FINANCIAL LIABILITY	М	W
11:56	7/31/2021	44	OPERATION WITHOUT REGISTRATION CARD OR PLATE	М	W
11:20	7/31/2021	24	OPERATION WITHOUT REGISTRATION CARD OR PLATE	М	W
15:33	7/31/2021	22	FAIL TO OBEY STOP SIGN AND YIELD RIGHT OF WAY	М	W

